

To the highest peak of the Silvretta.



To the highest peak of the Silvretta.

TAG 1

CHAMONNA LINARD

We meet shortly before dinner at the Linard hut, the Chamonna Linard. The hut is a newly built SAC hut in traditional style. It is maintained during the summer by members of the "Secziun Engiadina Bassa" of the SAC, who work for the benefit of the club and the guests without any compensation.

▲ 2327 m ② 2.5 Stunden ↑ 900 hm / 2.5 h

DAY 1

PIZ LINARD

The Piz Linard is the highest mountain of the Silvretta. From the hut we follow a hiking trail to Laj da Glims. Following the trail we now approach the south wall, through gullies we reach a less pronounced ridge next to the main gully. Over this we ascend in an easy scramble up to a ledge in the southwest ridge. We follow the ridge and soon reach the wonderful view summit.

We descend the same way.

▲ 3411 m · ○ 7 Stunden · ↑ 1100 hm / 4 h · ↓ 1400 hm / 3 h · △ Sure-footedness



To the highest peak of the Silvretta.

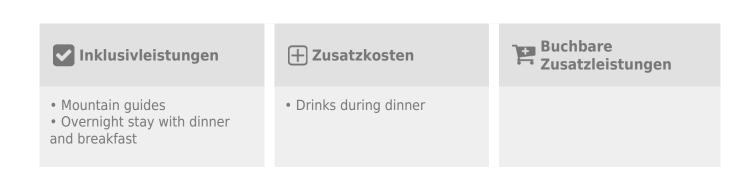
Preise Gruppe

(Mindestens 1 bis maximal 3 Teilnehmer)

Preise Privat

940 CHF	1 Participant
1180 CHF	2 Participants
1440 CHF	3 Participants

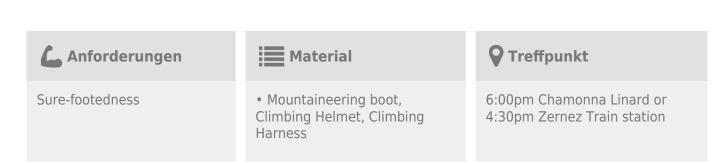
(Maximale Teilnehmerzahl pro Bergführer: 3)

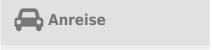




To the highest peak of the Silvretta.

Saison July - September		Wochentage Only Privat		Dauer 1 Tag	6	Schwierigkeit Easy
-------------------------	--	---------------------------	--	----------------	---	-----------------------





Parkplätze:In Lavin there are parking places just behind the village.

ÖV Arrival by train to Lavin.

Unterkunft / Komfort

Simple SAC hut. We will come back there again. That means you can deposit any extra material in the hut.

-`o॔g`- Good to know

The ascent to the hut can be shortened. With a driving permit we drive up to Plan dal Bügl (2000m): Meeting point at 4:30pm in Zernez.



To the highest peak of the Silvretta.